Figure 1

RIO GRANDE BOULEVARD AT ASPEN AVENUE - ALTERNATIVE 1 Driveway restricted to right-in/right-out. Provide lanscape strip along curb and relocate utility poles RIO GRANDE BLVD ASPEN AVE One Way Cycle Track Burger King and Starbucks Site Under Río Grande Boulevard Complete Street Concept Plan

Kimley » Horn

Figure 2

RIO GRANDE BOULEVARD AT ASPEN AVENUE - ALTERNATIVE 2

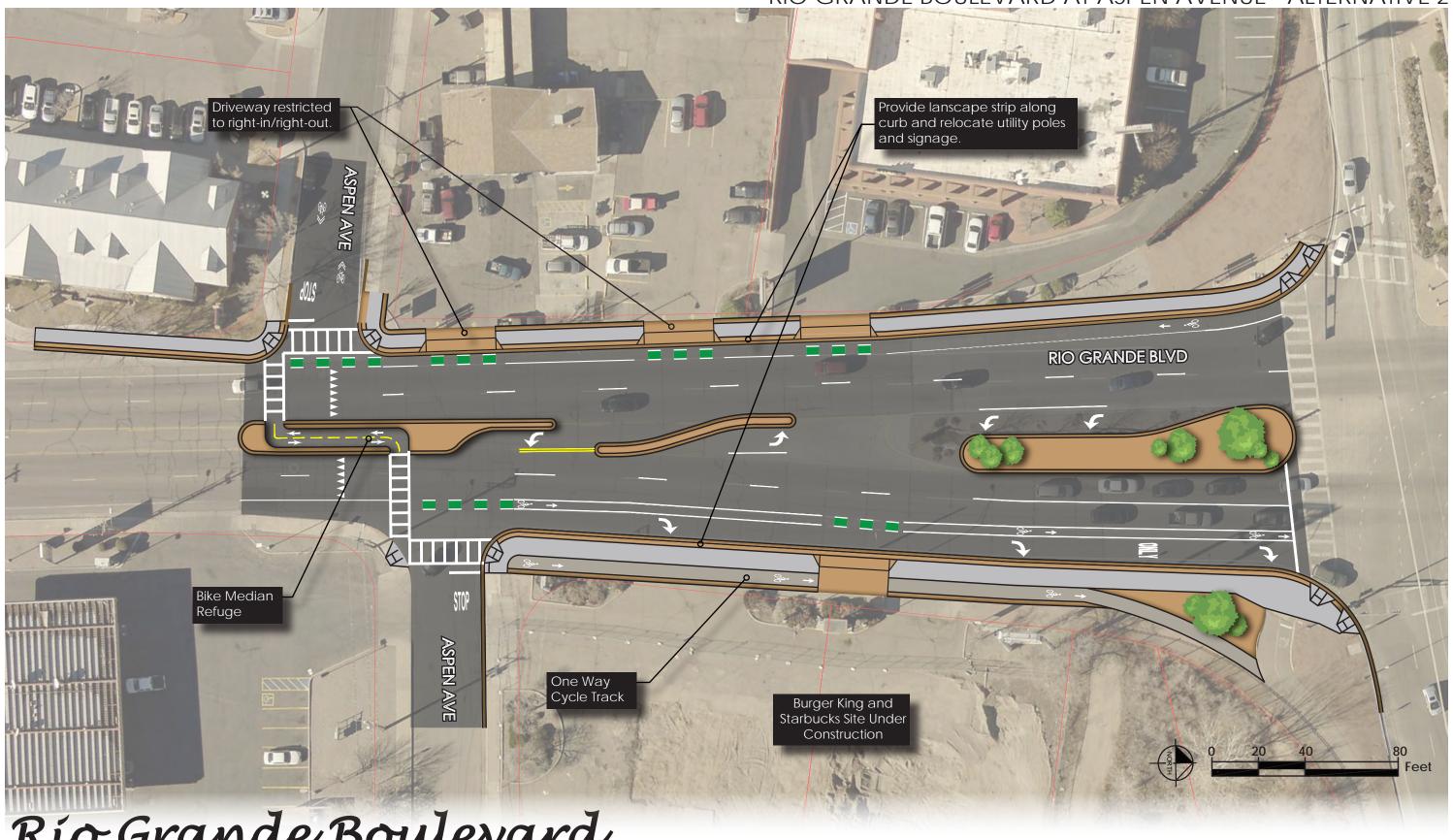




Figure 3

RIO GRANDE BOULEVARD AT ASPEN AVENUE - ALTERNATIVE 3

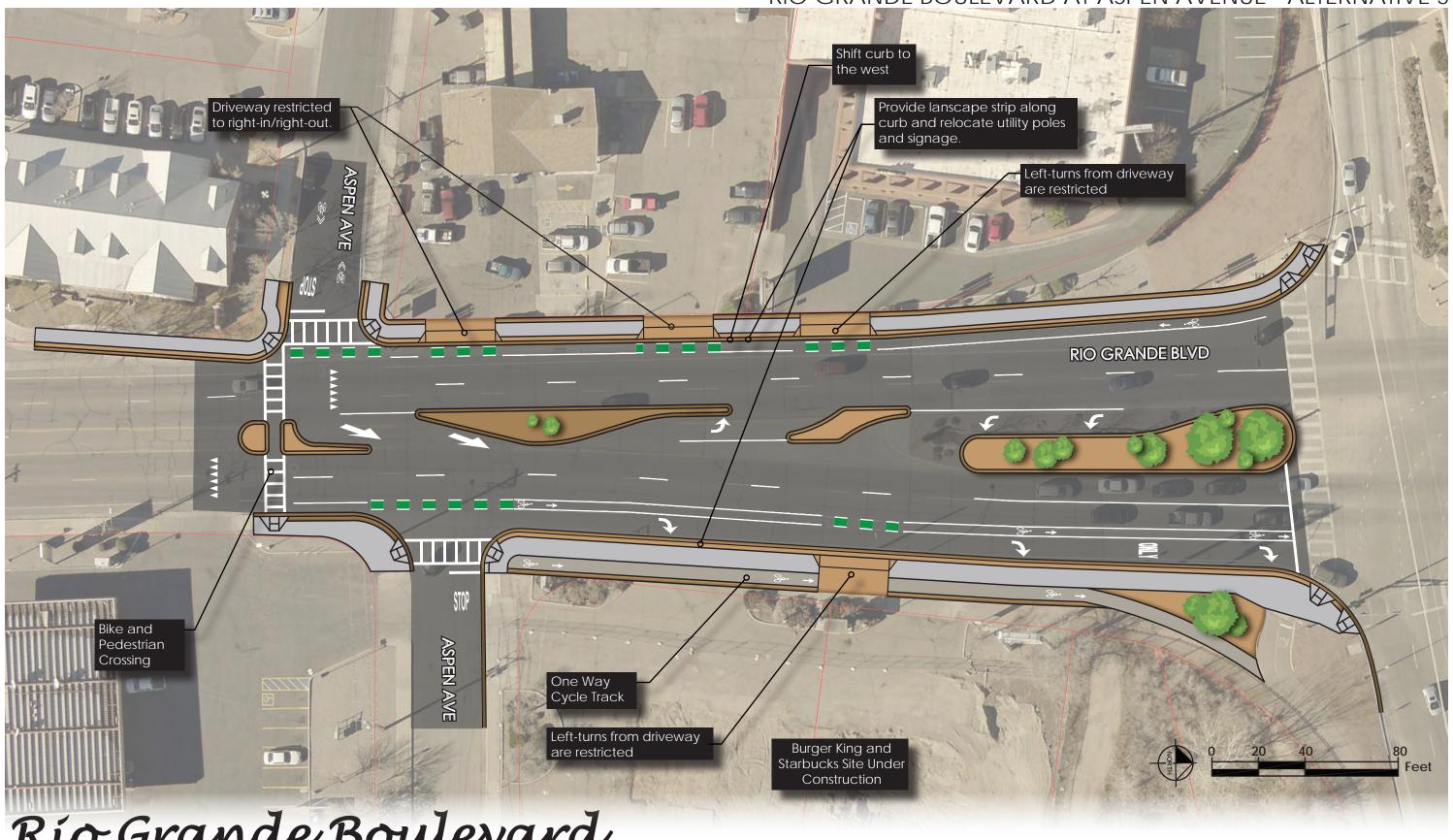
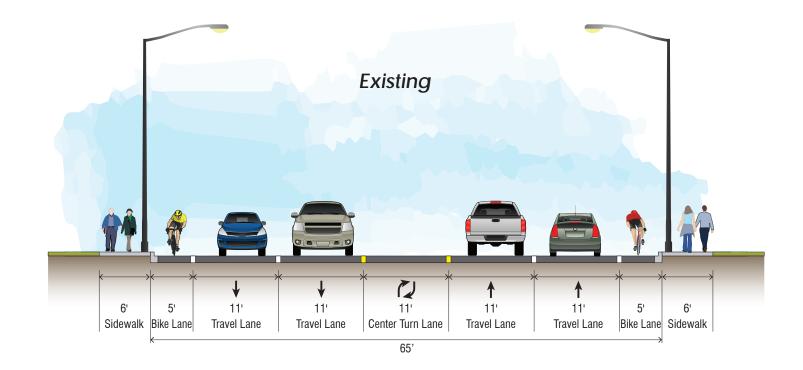
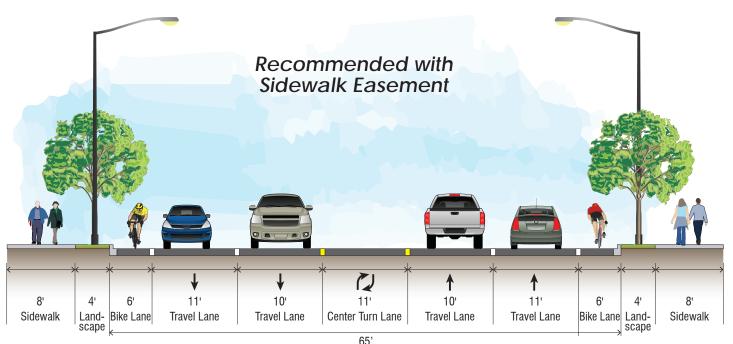




Figure 4

RIO GRANDE BOULEVARD - RECOMMENDED FUTURE CROSS SECTION ASPEN AVENUE TO MOUNTAIN ROAD





Note: Bike lanes will have dashed green paint at conflict zones



Figure 5

RIO GRANDE BOULEVARD AT BELLAMAH AVENUE CARSON RD Provide lanscape strip along curb and relocate utility poles Provide new curb ramp RIO GRANDE BLVD Potential location fo Reconstruct curb ramps gateway signage and relocate utility and signal poles RE-See Figure 4 for future frontage enhancements See Figure 4 for future rontage enhancements



Figure 6

RIO GRANDE BOULEVARD AT MOUNTAIN ROAD - ALTERNATIVE 1 RIO GRANDE BLVD Intersection Improvements: • Provide Directional Ramps Add Bulb-outs Add Two-stage Left-turn Boxes • Add Bike Boxes Relocate Street Light MOUNTAIN RD Relocate Light Pole MAIN ST PO GRANDE BLVD Redesign Retaining Close Free Right Turning Movement to Romero St Grande Blvd



Figure 7

RIO GRANDE BOULEVARD AT MOUNTAIN ROAD - ALTERNATIVE 2

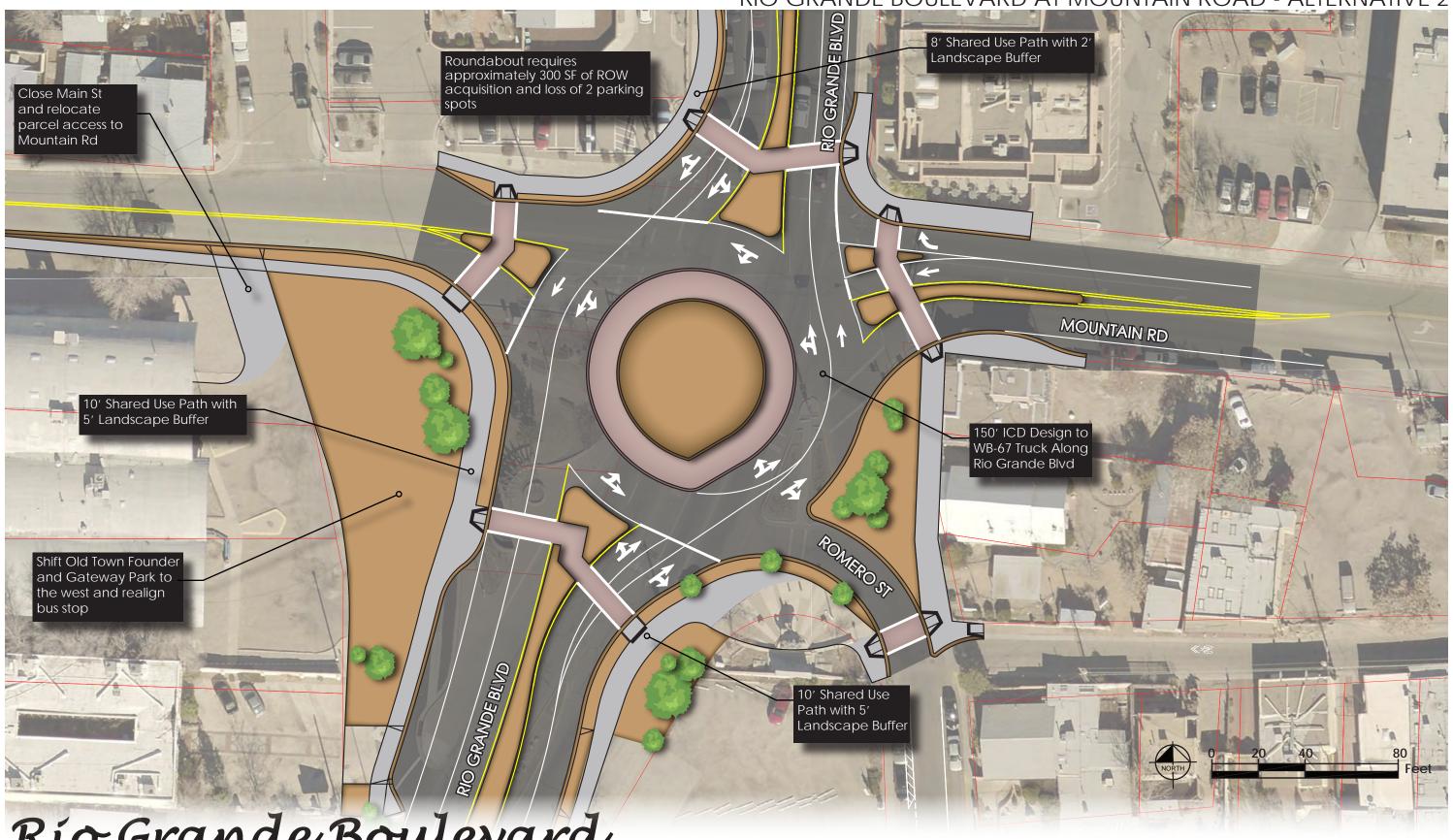




Figure 8
RIO GRANDE BOULEVARD AT HOLLYWOOD AVENUE





Figure 9

RIO GRANDE BOULEVARD AT ALHAMBRA AVENUE - ALTERNATIVE 1





Figure 10 RIO GRANDE BOULEVARD AT ALHAMBRA AVENUE - ALTERNATIVE 2





Figure 11
RIO GRANDE BOULEVARD AT ALHAMBRA AVENUE - ALTERNATIVE 4





Figure 12
SAN PASQUALE AVENUE AT CHACOMA PLACE





